



HOMELIFE ADVANTAGE REALTY (CENTRAL VALLEY) LTD.

Joe Varing - Personal Real Estate Corporation Ltd. 604.565.3478 | info@varinggroup.com

360-3033 Immel Street, Abbotsford, BC V2S 6S2

This document has been prepared by Varing Marketing Group for marketing and general information only. Varing Marketing Group believes the information contained in this information package is correct, but makes no representations or warranties with respect thereto. Interested parties should complete their own independent investigations and enquiries as to the ownership and condition of the property and its suitability for any particular purpose. Not intended to cause breach of existing agency agreement.

PROPERTY DESCRIPTION

CIVIC ADDRESS: 8471 + 8467 Jennings St, Mission, BC

AREA: Cedar Valley

DESIGNATION: Attached Multi Unit Residential

SIZE: 1.88 Acres

OPPORTUNITY:

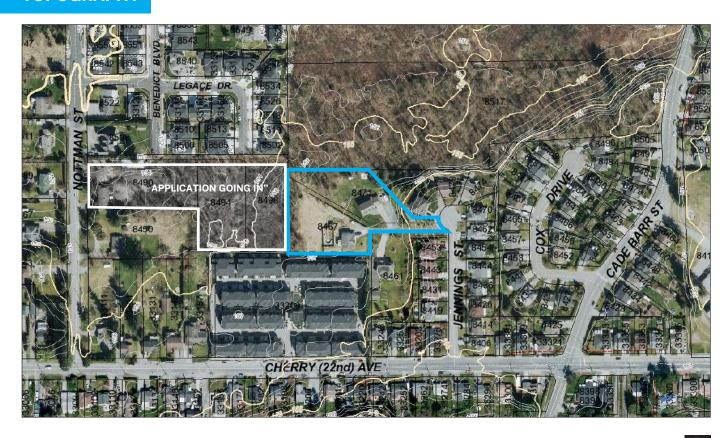
• Designated Attached Multi-Unit Residential – includes apartments, rowhouses, townhouses, or duplexes (1.0 FSR). The applicant has proposed 45 Townhome Units + 1 Single Family Remnant Lot.

- Price: Appx \$180-190K/door + raw lot.
- 2 very well-kept and maintained rental homes. Make it easy to finance/hold till you wait for permits.
- 2 titles. Make it easy to finance/hold till you wait for permits.
- Infill, access from the west. The western neighbor will move forward in due course and bring all required infrastructure to the western PL of the subject.
- Neighboring properties located in Mission's Cedar Valley Plan. In a desirable location within a 5-minute walk to Edwin S Richard Elementary School and a 5-minute drive to Heritage Park Middle School & Mission Senior Secondary School.
- Amenities such as Centennial Park are located within a guick 3-minute drive.
- · Call us for more intel on this.

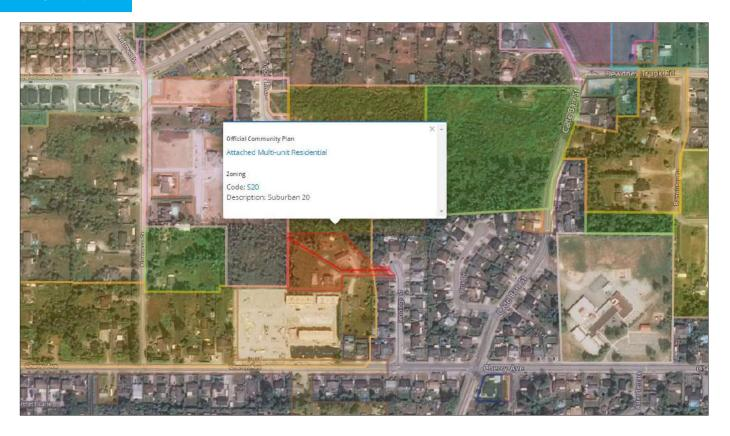
AERIAL VIEW



TOPOGRAPHY



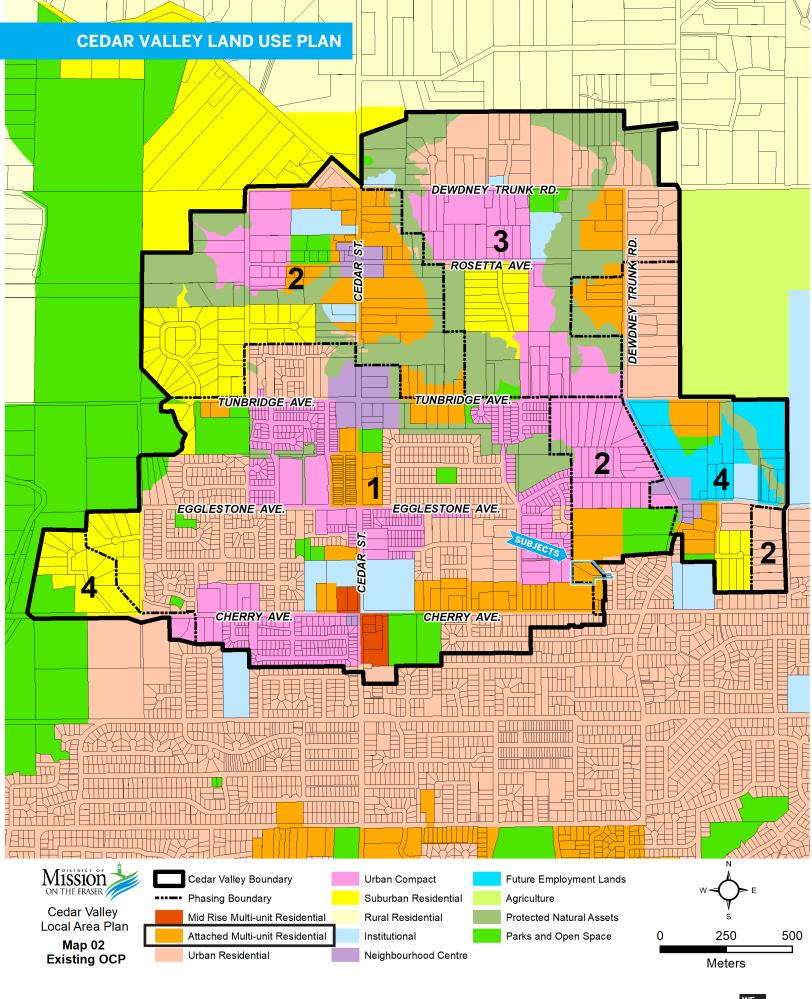
LEGAL VIEW

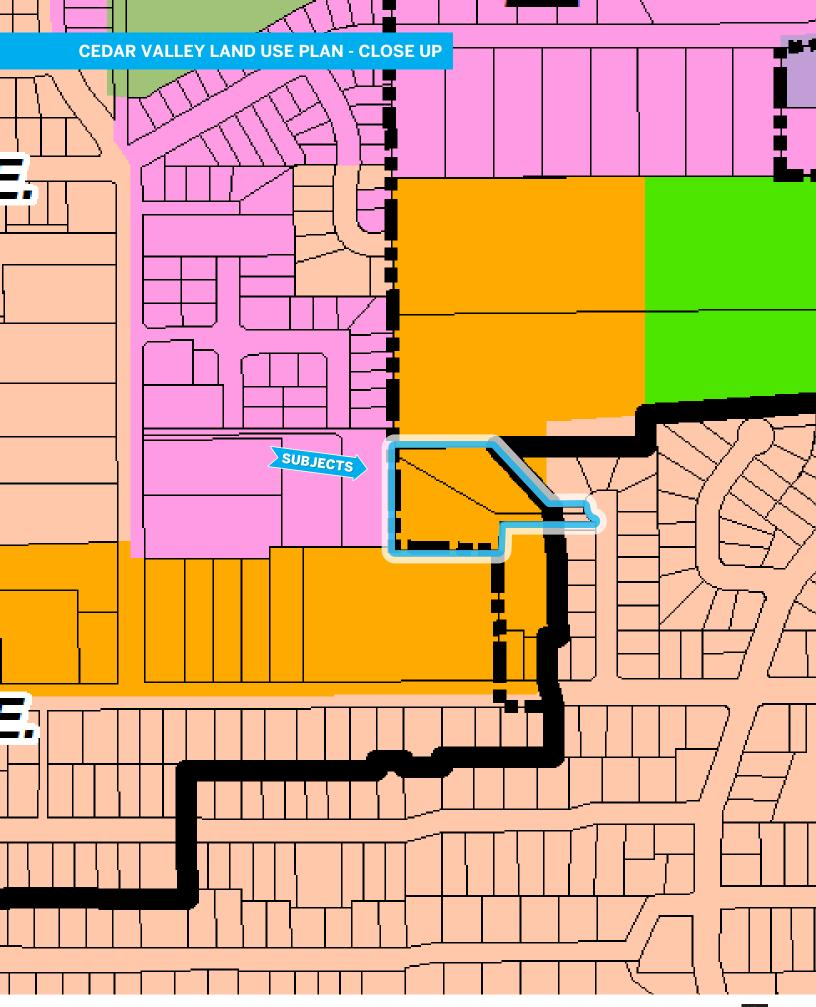


DIMENSIONS

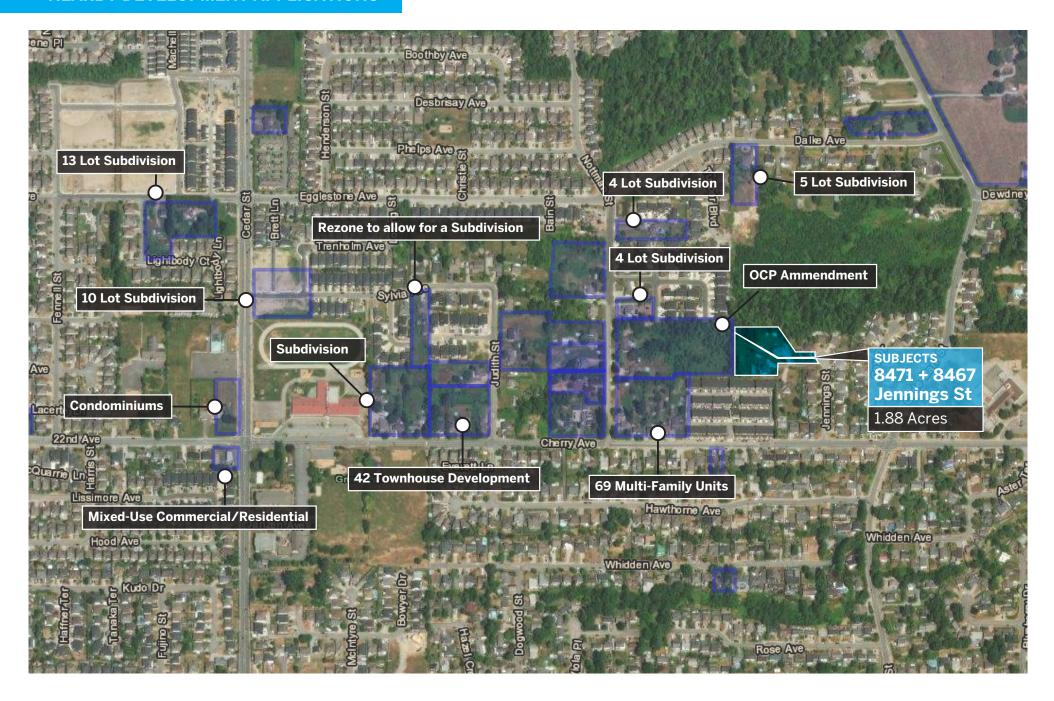
SUBJECT DIMENSIONS SHOWN IN METERS



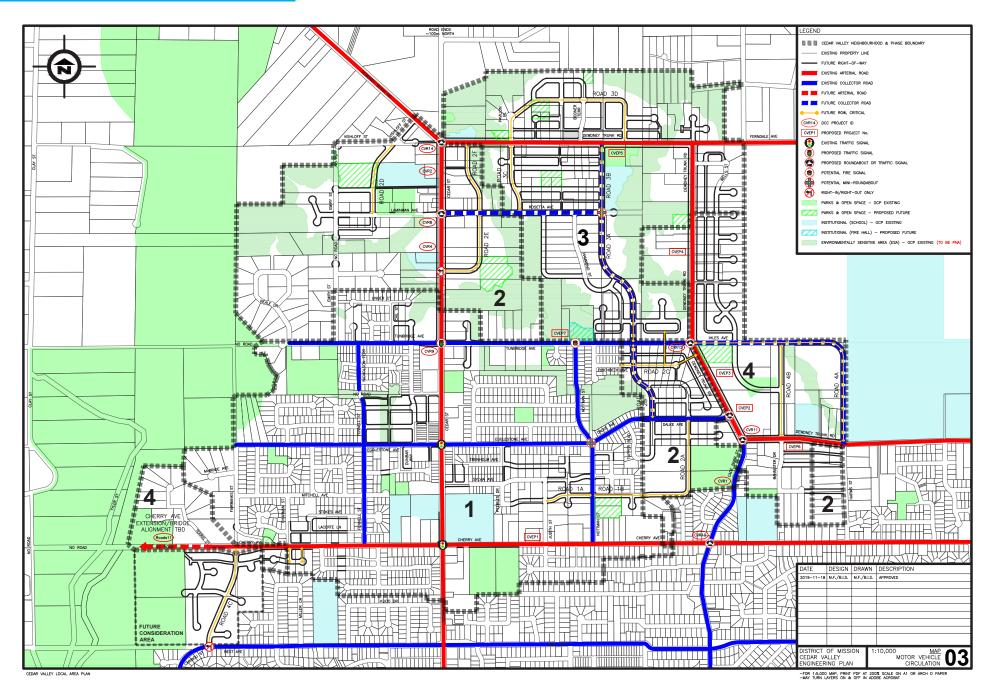


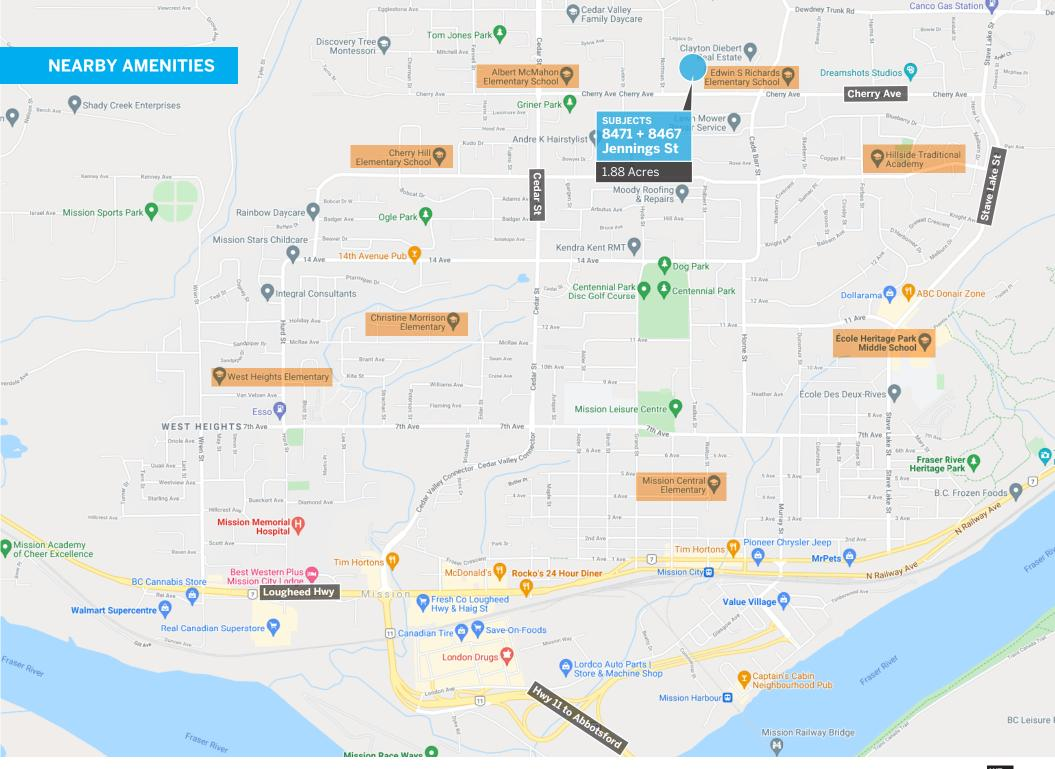


NEARBY DEVELOPMENT APPLICATIONS



CEDAR VALLEY ROAD NETWORK







TOPOGRAPHIC SITE PLAN

